What we know about ocean acidification status and trends on the West Coast

Dr. Simone Alin



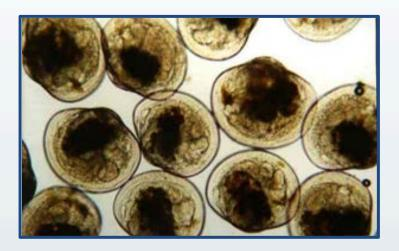
With thanks to Tessa Hill, Richard Feely, Brendan Carter, Adrienne Sutton, Jan Newton, Francis Chan, Brian Gaylord, Dana Greeley, and many others



Indicators of Climate Change in California Workshop (June 16, 2015)



Pacific Northwest hatchery failures





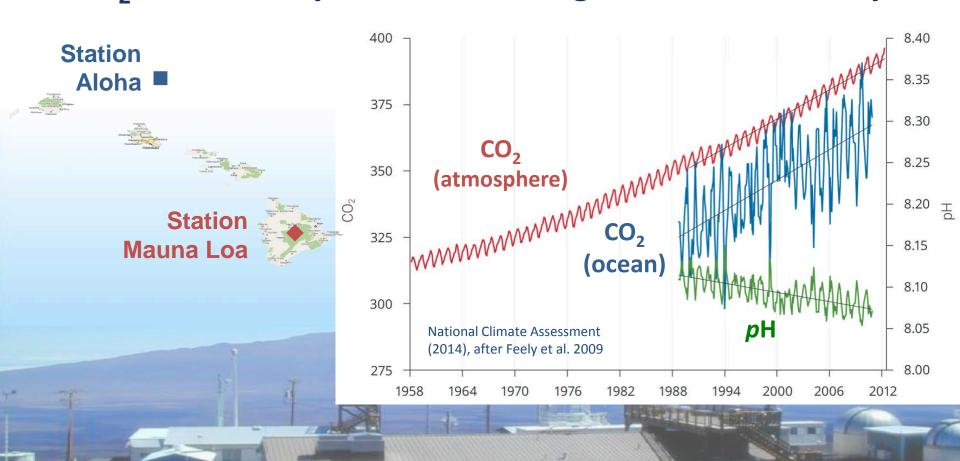
Photos: Taylor Shellfish

"Between 2005 and 2009, disastrous production failures at Pacific Northwest oyster hatcheries signaled a shift in ocean chemistry that has profound implications for Washington's marine environment."

Washington Blue Ribbon Panel on Ocean Acidification 2012



CO₂ absorbed by the ocean changes ocean chemistry



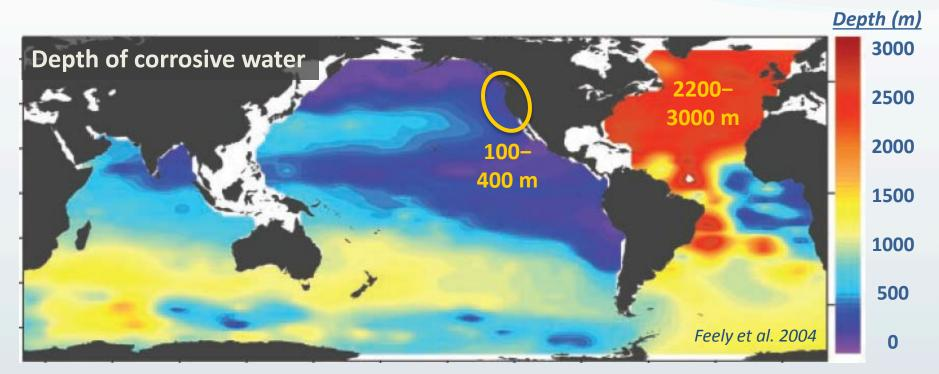
Ocean Acidification (OA) Chemistry 101

carbonic carbon water dioxide hydrogen bicarbonate H+ + HCO₃ casaturation H+ + CO₃²state (Ω)

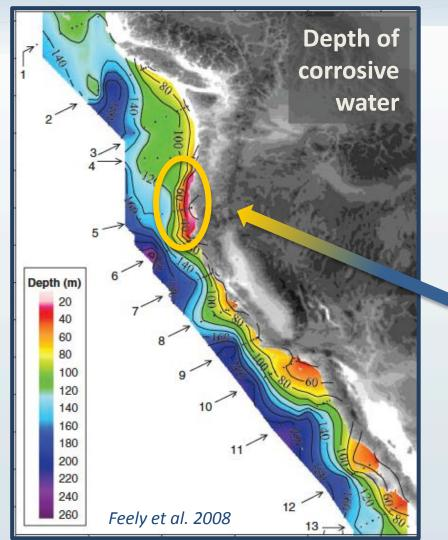
Socioeconomic benefits of West Coast fisheries



Global context for West Coast ocean acidification

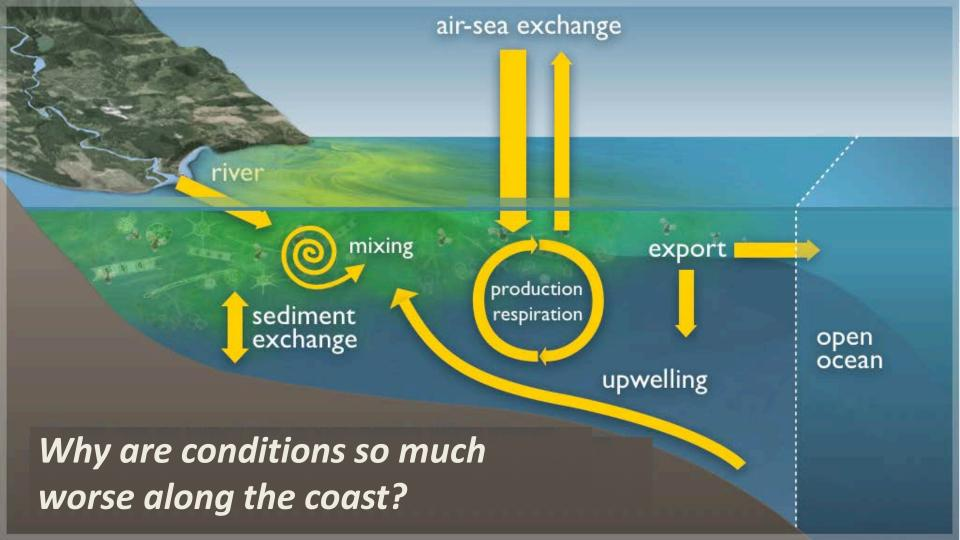


- The ocean absorbs 30% of CO₂ emitted to the atmosphere by human activities.
- CO_2 -driven acidification brings corrosive water closer to the surface by 1–3 m/yr (3–10 ft/yr).



First West Coast observations of ocean acidification May-June 2007

Corrosive waters reach the surface along the West Coast at times during the summer upwelling season.

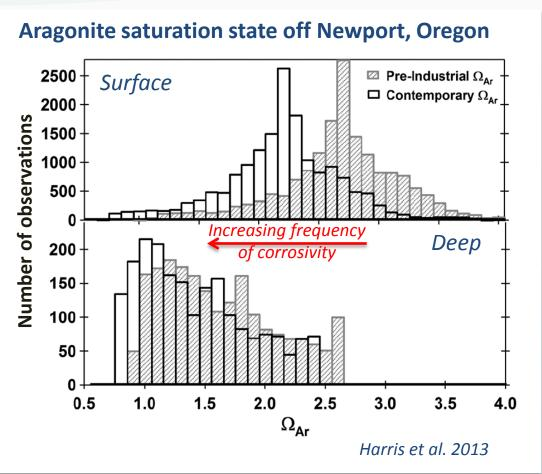


Present-day conditions along the West Coast

- Spatial surveys of carbonate chemistry done on ship-based research "cruises" in 2007, 2011, 2012, 2013, and 2016.
- We also measure high-resolution changes in chemistry at several time-series moorings along the West Coast (☆).
- Areas of corrosive conditions at the surface and everywhere at 125 m during summer. Upwelling, production/respiration, and rivers are important contributors.
 Feely, Alin, Chan,

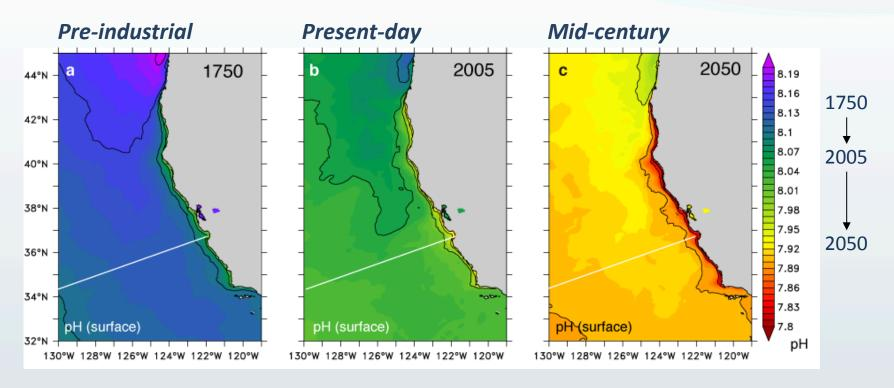
Hill et al., in prep

Estimated chemistry changes since pre-industrial

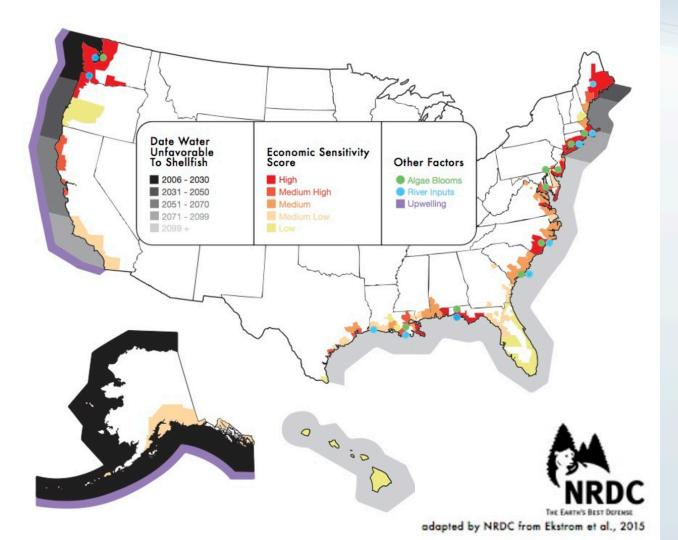


- Estimated mean present-day Ω_{arag} is 0.52 lower than during the pre-industrial (Oregon).
- Frequency of corrosive conditions in shelf water has increased by 20–26% (Oregon, Washington).

Past, present, and projected pH along West Coast



 Projected change over next 35 years is accelerating and projected to be greater than since 1750.




Socioeconomic vulnerability analysis

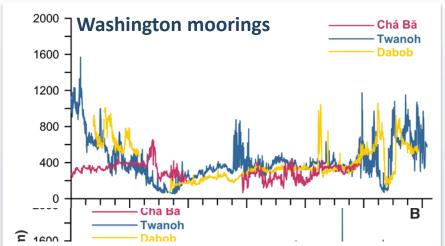
- information about environmental conditions, economic sensitivity, and exacerbating factors.
- West Coast and Alaska have highest vulnerability, decreasing to south.

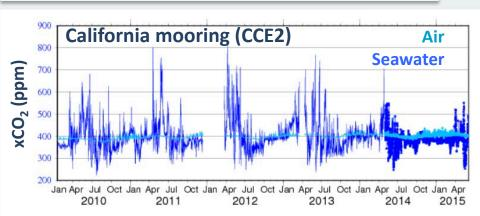
So what do we know about ocean acidification on the West Coast?

- Many areas experience corrosive conditions
- Strong variability
 - North to south
 - Onshore to offshore
 - Seasonal to decadal
- Ocean acidification will exacerbate naturally challenging conditions.



OA indicators along West Coast: under development



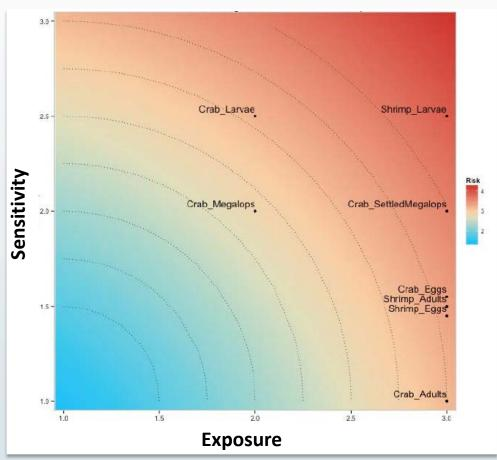


Indicators might track changes in:

- Annual CO₂, pH, Ω_{aragonite}
 extremes
- Annual averages
- Corrosive events ("carbonate weather")
 - Frequency
 - Duration
 - Intensity
- Seasonal first & last appearance of corrosive waters in key habitats

Alin et al. in press, Sutton et al. in prep.

Indicator - Mapping biogeochemistry vs. species distributions



Species by Life History Stage	Sensitivity Value	Percent Exposure	Exposure Value	Risk Score
Crab Eggs	1.5	87.6	3	3.4
Crab Larvae	21	35.5	2	2.8
Crab Megalops	2	29.1	2	2.8
Crab Settled Megalops	2	58.6	3	3.6
Crab Adults	12,3	76.2	3	3.2
Shrimp Eggs	1.54	95.9	3	3.4
Shrimp Larvae	2.54,5	81.3	3	3.9
Shrimp Adults	1.56	89.1	3	3.4

- Risk assessment for individual species is underway.
- Ultimately we hope to be able to overlay maps of species distributions with forecasts of biogeochemical conditions.

Closing thoughts

- Acidity is projected to increase (= pH decrease) and aragonite saturation state to decrease at accelerating rates in the future due to ongoing CO₂ emissions.
- Many potential indicators to track (under development).
- Clean Water Act specifies pH criteria that may provide a route for management/regulation based on changing chemistry.
- However, regional inputs through rivers and stormwater runoff may be more amenable to state level action.